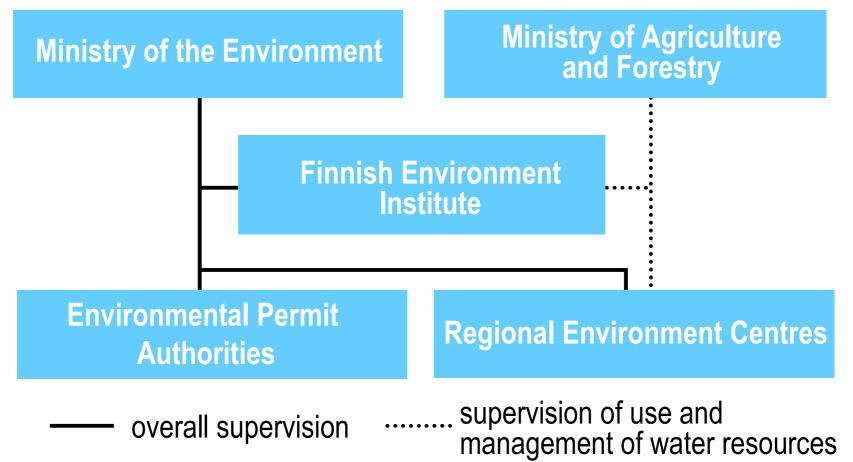
The implementation of the water framework directive in Finland Heikki Mäkinen 27.1.2004

# SYKE in the Finnish Environmental Administration



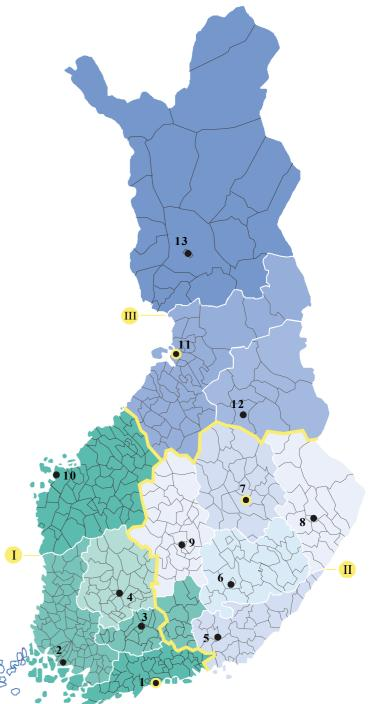
#### Environmental Administration Regional Administration

**Regional Environment Centres** 

1 Uusimaa
 2 Southwest Finland
 3 Häme
 4 Pirkanmaa
 5 Southeast Finland
 6 South Savo
 7 North Savo
 8 North Karelia
 9 Central Finland
 10 West Finland
 11 North Ostrobothnia
 12 Kainuu
 13 Lapland

**Environmental Permit Authorities** 

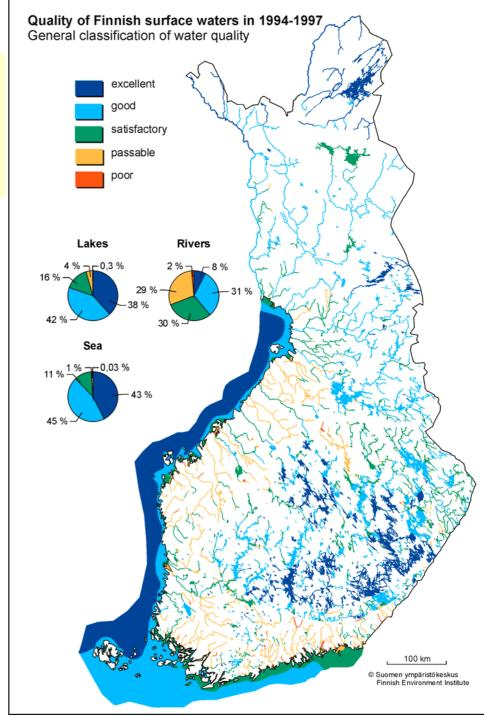
I Western Finland II Eastern Finland III Northern Finland



Quality of surface waters in 1994–1997

#### Lakes

- >1 km<sup>2</sup> were included
- 93 % of total lake area was classified
- 38 % excellent
  42 % good
  16 % satisfactory
  4 % passable
  0.3 % poor



Antikainen, et al. (2000)

## Governance of water management according to WFD

- Communicative planning in river basin districts
- Transparency of planning
- should be finalized by next summer

#### Aggregating national guidances

WFD is unclear and needs explication

- •Two levels of guidances: EU and national
- •Guidances in Finnish
- •Issues: water bodies, pressures and impacts, economic analysis, protected areas

### Oulujoki pilot-project

Main issues

 Water bodies,
 pressures and impacts,
 economic analysis,
 protected areas
 public participation



