





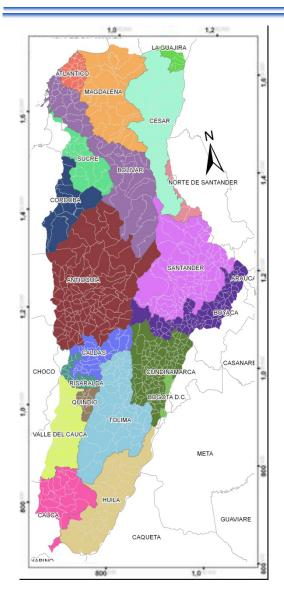
MANAGEMENT PLAN OF THE MAGDALENA RIVER BASIN (PMC)

- Basin Area Magdalena-Cauca 257.000 Km²
- 33'000'000 in habitants,
 70% of Colombian Population
- PMC, has been developed in 5 phases since 2006. Lifetime 2009-2019



MANAGEMENT PLAN OF THE MAGDALENA RIVER BASIN





What is PMC?

- A technical tool which allow CORMAGDALENA to fulfill its legal obligations:
 - COORDINATION AND SUPERVISION OF:
 - HIDROLOGIC MANAGEMENT
 - INTEGRATED MANAGEMENT OF MAGDALENA RIVER

INVOLVING THE REGIONAL ENVIRONMENTAL AUTHORITIES AND OTHERS BASIN ACTORS

INSTITUTIONS, AND FRACTIONING OF GOVERNANCE

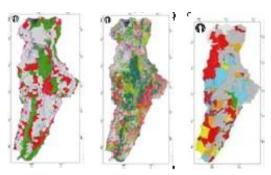
- 24 Regional environmental authorities
- 729 municipalities
- 28 Departments (State or Provinces)

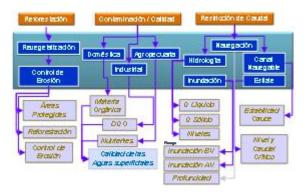
PMC COMPONENTS



Thematic Axes

- Reforestation
- Water Pollution
- Artificial Flow Management
- Indicators System
- The Sceneries
 - Current Status,
 - Quality Objectives,
 - Interventions' Priorization
- The Action Plan
- Management Platform

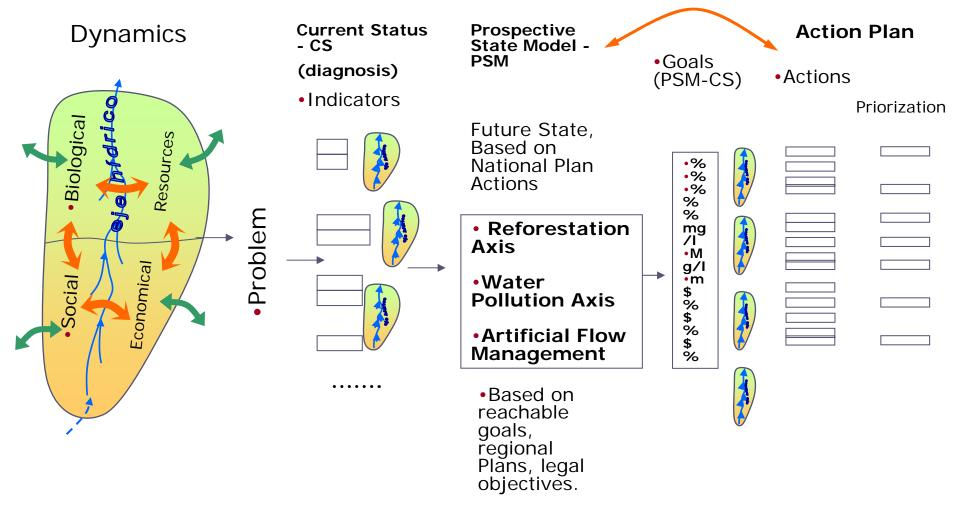






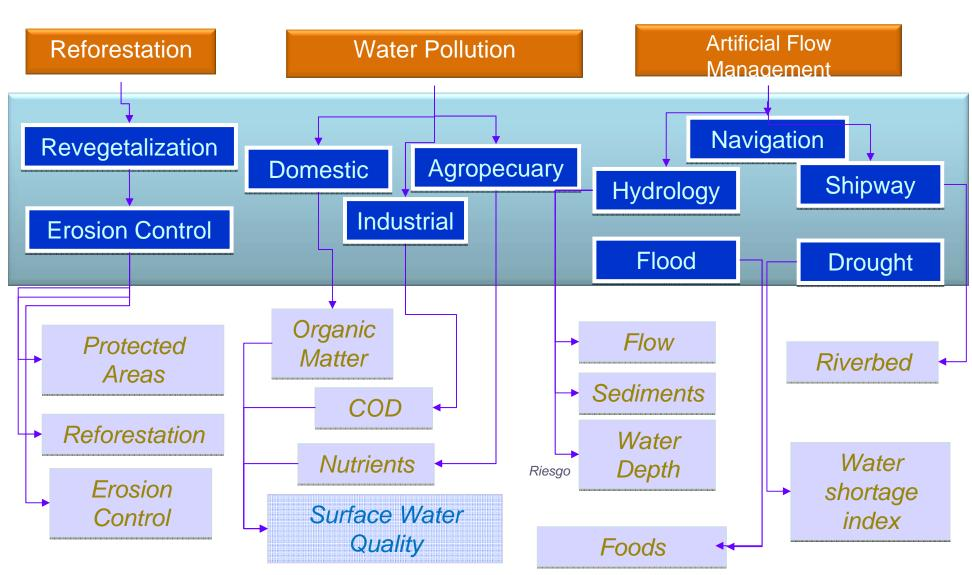
GENERAL SCHEME OF PMC MODEL



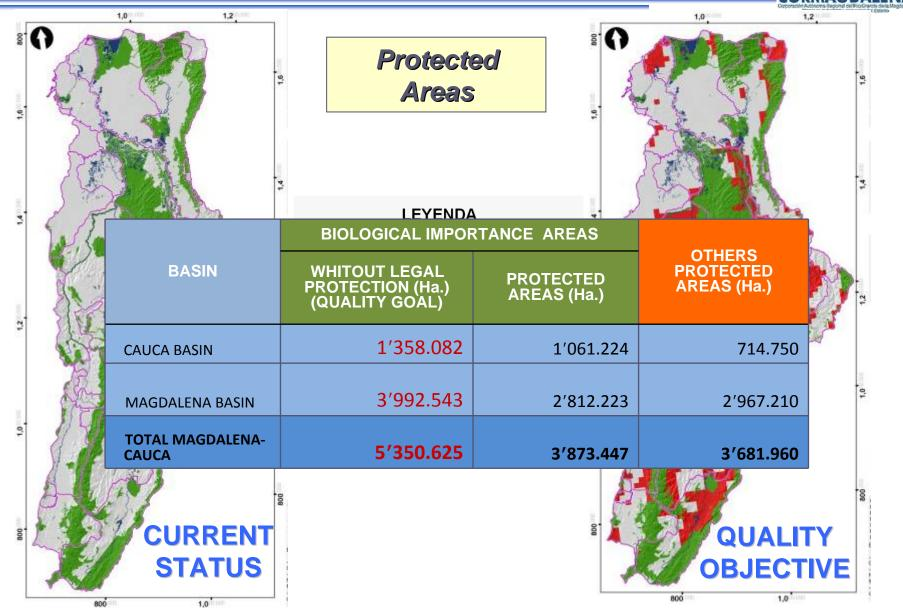


PMC INDICATORS SYSTEM













THANK YOU

GRACIAS

www.cormagdalena.com.c

mlondono@cormgadalena.com.co